

## Iris HANO Scattered Sites Strategy

September 1st, 2020



#### IRIS DEVELOPMENT TEAM

The mission of Iris Development is to create sustainable, attractive and diverse rental and for-sale housing communities. The Iris team draws from a wealth of local, national and international experience and education in fields such as construction management, ground-up development, design, sustainability, and financial management.

Our investment strategy, which focuses on those areas that show a balanced combination of unrealized promise yet strong fundamentals, allows for wealth creation for residents, communities, and Iris and its investors alike. Our base, the resilient Crescent City, is a guiding example for this, as a place where doing well and doing good are inextricably linked.



Curtis Doucette, Jr.
Managing Partner
P 504.621.9337
cdoucette@irisdevco.com



Immanuel Gilen
Managing Partner
P 347.500.0451
iqilen@irisdevco.com



Wendy T. Hoffman Managing Partner P 916.390.6697 whoffman@irisdevco.com



Lauranne Snick Development Associate P 322.207.6430 lauranne@irisdevco.com



Brett Blake
Project Manager
P 504.351.2348
brett@irisdevco.com

#### IRIS DEVELOPMENT TRACK RECORD

- \$90+ million developed or in pre-development, approximately \$30 million in Louisiana
- 14 single family homes built and sold, 170 rentals developed and over 450 in the pipeline



SOFT SECOND HOME PROGRAM, NEW ORLEANS, 2012 - 2013



MAGNOLIA GARDENS, NEW ORLEANS 2014 - 2017



2930 BURGUNDY, NEW ORLEANS IN CONSTRUCTION



4218 S. CARROLLTON AVE, NEW ORLEANS 2017 - 2019



NCP/ NIHOP RFP, NEW YORK IN CONSTRUCTION



NORA HOUSING INVESTMENT PROGRAM, NEW ORLEANS 2018 - 2019



CHICAGO SINGLE-FAMILY PORTFOLIO, 2014 - 2018



NORA St. ANN, NEW ORLEANS IN CONSTRUCTION



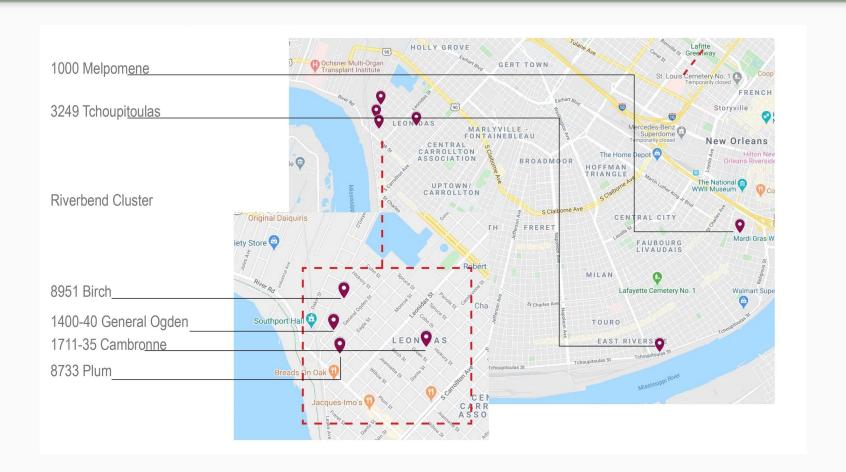
RENAISSANCE OAKS HOUMA IN CONSTRUCTION

#### PROJECT OVERVIEW & FINANCING STRATEGIES

- 117 new housing units in the city of New Orleans, fully two thirds of which affordable at or below 80% of AMI.
  - 99 rentals, utilizing 58 Project Base Vouchers
  - 18 homeownership opportunities, with 10 affordable
- Single-family for-sale homes and small rental properties in Riverbend, Uptown and Lower Garden District neighborhoods.
- Collaboration with Crescent City Community Land Trust (CCCLT) to produce affordable home ownership opportunities in perpetuity.
- Total development cost: \$14,542,483

Type of Financing/ Value	Source
Predevelopment Loan \$100,000*	Enterprise Community Partners
Construction Loan Amount \$12.3MM*	Home Bank (Potentially w/ Blue Hub Capital)
PILOT/(TBD)	Finance Authority of New Orleans or Industrial Development Board
Project Based Vouchers	Housing Authority of New Orleans
HOME Funds \$1.5 MM (Conditional Award)*	City of New Orleans Office of Community Development
Affordable Housing Program \$580,000 (To Apply)	Federal Home Loan Bank of Dallas
Permanent Loan \$12.3 MM*	Bellwether (FMAC, FNMA, or CMBS)

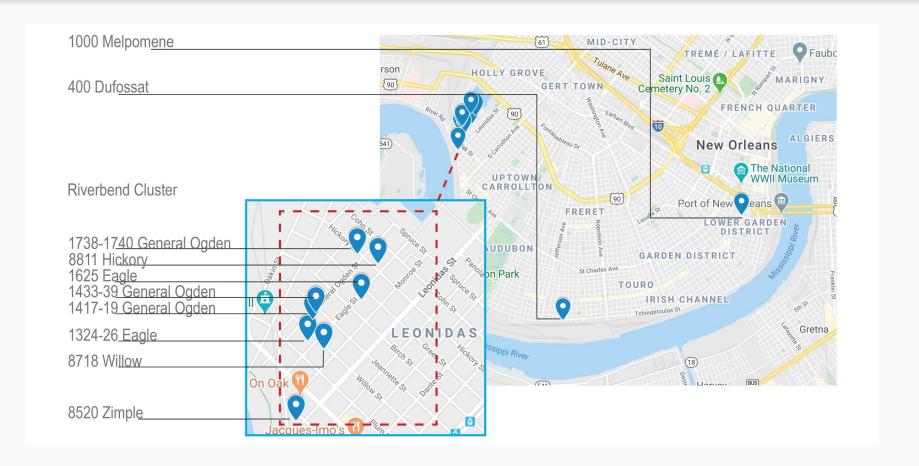
#### RENTAL PROJECT LOCATION MAP



#### RENTAL PROGRAM

Rental Program				
Phase	Address	Market	Affordable	Total
Estimated Start Date -	- End of 2020/ Estimated Duration of Project: 15 Months	W		
1	8951 Birch Street	0	6	6
1	8729-8733 Plum Street	0	6	6
1	1000 Melpomene Street	2	4	6
1	1400-40 Gen Ogden Street	8	12	20
Estimated Start Date – Spring of 2021/ Estimated Duration of Project: 12 Months				
2	1715-1735 Cambronne Street	8	6	14
Estimated Start Date – Fall of 2021/ Estimated Duration of Project: TBD				
3	3249 Tchoupitoulas	11	36	47
<b>SUBTOTAL</b> 29 70 99				


#### **HOMEOWNER PROJECT LOCATION MAP**



#### HOMEOWNERSHIP PROGRAM

Homeownership Program				
Phase	Address	Market	Affordable	Total
Estimated Start Date -	- Spring of 2021/ Estimated Duration of Project: 10 Month	IS		
1	400 Dufossat Street	5	1	6
Estimated Start Date -	Estimated Start Date – End of 2021/ Estimated Duration of Project: 8 Months			
2	8520 Zimple Street	1	0	1
2	1000-1016 Melpomene Street	2	1	3
Estimated Start Date -	Estimated Start Date – Fall of 2022/ Estimated Duration of Project: 8 Months			
3	1324-1326 Eagle Street	0	1	1
3	1625 Eagle Street	0	1	1
3	8718 Willow Street	0	1	1
3	1417-1419 Gen Ogden	0	1	1
3	1433-1439 Gen Ogden	0	1	1
3	1738-1740 Gen Ogden	0	1	1
3	8811 Hickory Street	0	2	2
	SUBTOTAL	8	10	18

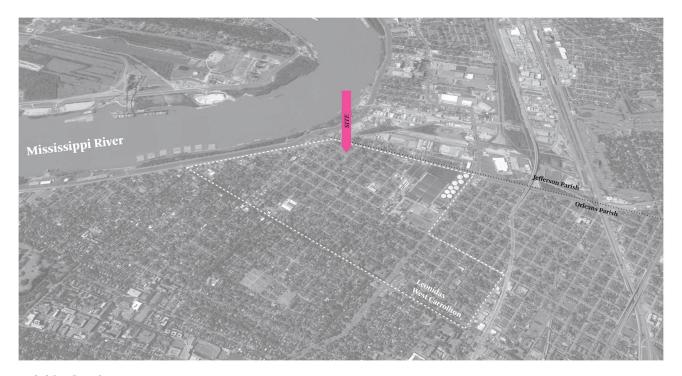
## RENTAL SITES DESIGN UPDATE



## General Ogden

Unit Mix	4 -1BR/ 8 -2BR/ 8 -3BR
Number of Buildings	10
PBV/ Market	12 PBV/ 8 Market

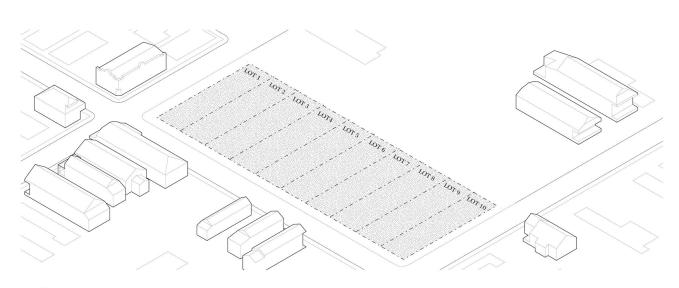
#### SITE LOCATION/ NEIGHBORHOOD



Neighborhood

O[T / 1400-1440 General Ogden / 30 July 2020

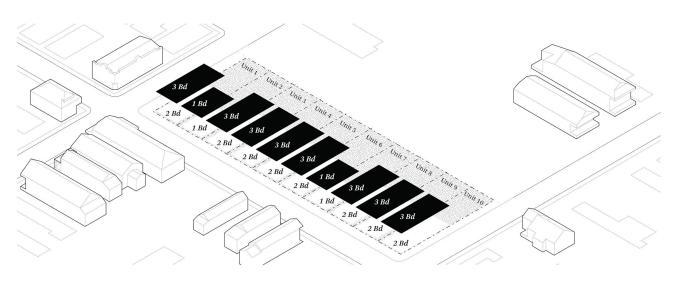
#### LOT LAYOUT



**Lot Layout** 

OJT / 1400-1440 General Ogden / 30 July 2020

#### UNIT PLACEMENT



#### **Unit Placement**

OJT / 1400-1440 General Ogden / 30 July 2020

5

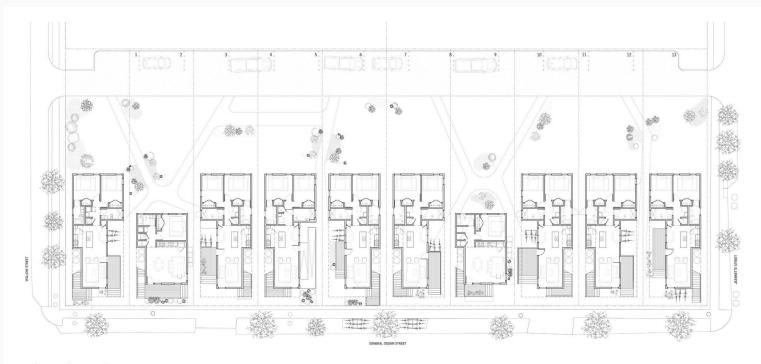
#### STREET VIEW ALONG GENERAL OGDEN



#### **ENTRYWAY VIEW**



#### FIRST FLOOR PLAN



#### First Floor Plan

OJT / 1400-1440 General Ogden / 30 July 2020

#### **GROUND FLOOR EXTERIOR**



#### **Ground Floor Exterior Spaces**

OJT / 1400-1440 General Ogden / 30 July 2020

#### SECOND FLOOR PLAN



#### **DESIGN REVISIONS**

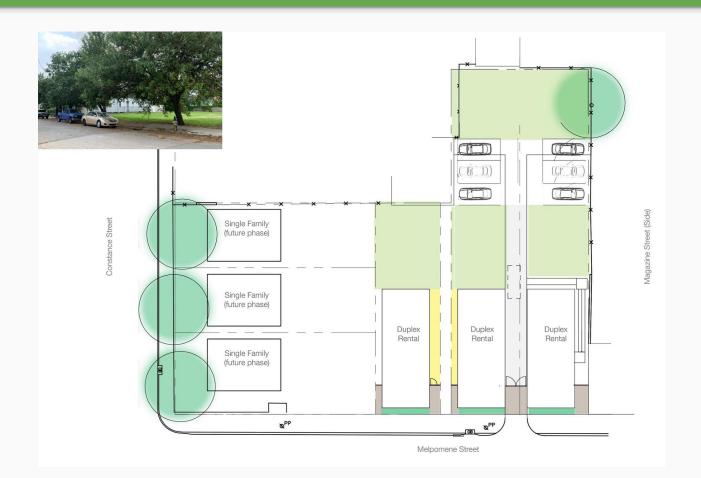
- Moved all buildings away from Ogden property line to create planting areas and gathering space in front of the buildings.
- Added bike racks, landscaping and other amenities at home entries and shared spaces.
- Increased parking in rear of site.
- Modified angle soffit condition on second floor porches to flatten them out.
- Converted closed rails on second floor balconies to open rails.
- Modified porch areas and entry steps to create stoops and other communal conditions.
- We're looking at modifying parking area street access to diminish nuisance of exiting cars.



# Melpomene

Unit Mix	3 -2BR/ 3 -3BR
Number of Buildings	3
PBV/ Market	4 PBV/ 2 Market

#### SITE PLAN



#### **ELEVATION/ PERSPECTIVE**



North (Melpomene Street Side) Elevation



Melpomene Street Side

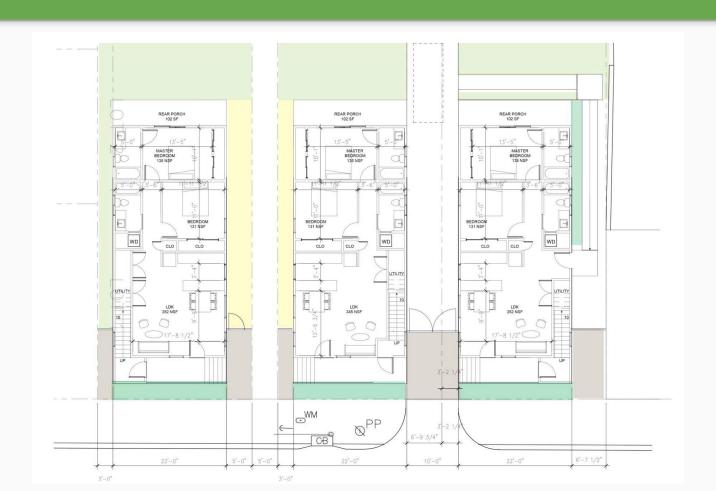


View from Magazine St.



Melpomene Street View

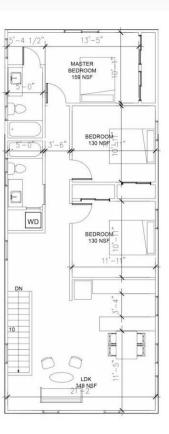
#### FLOOR PLAN LEVEL 1 (2 BR + 2 Bath)



#### FLOOR PLAN LEVEL 2 (3 BR + 2 Bath)







#### **DESIGN REVISIONS**

- Consult with architect and arborist to maintain and keep the oak trees on Constance Street.
- We obtain a conceptual approval from the HDLC ARC committees and the HDLC commissions.
- Elevate first floor ceiling height 12' and second floor ceiling height 10' to fit within the neighborhood context



# Plum/Birch (2 sites)

Unit Mix	6 -2BR/ 6 -3BR
Number of Buildings	6
PBV/ Market	12 PBV

#### NEIGHBORHOOD CONTEXT







Plum St. View from Monroe St. Intersection

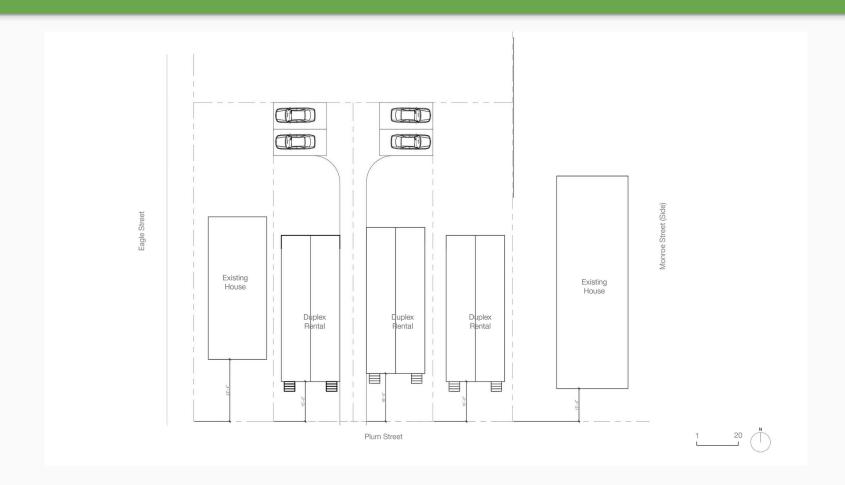
Site View

Plum St. View from Fagle St. Intersection





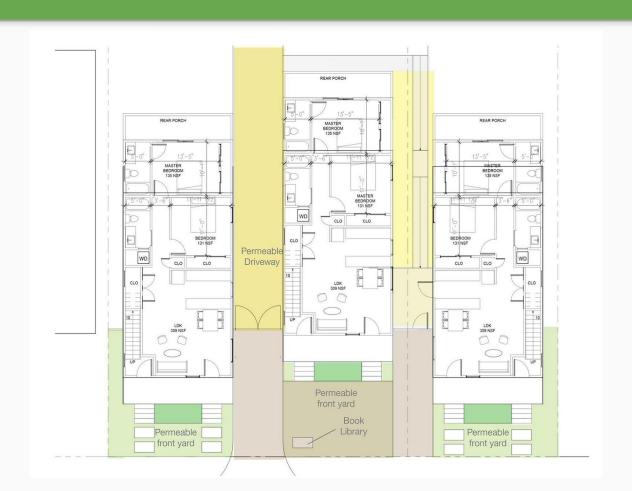
#### SITE PLAN




#### ELEVATION/ PERSPECTIVE




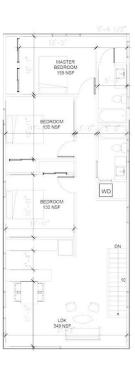
#### FLOOR PLAN LEVEL 1 (2 BR + 2 Bath)



#### FLOOR PLAN LEVEL 2 (3 BR + 2 Bath)








#### LANDSCAPE









Intimate Community Interaction









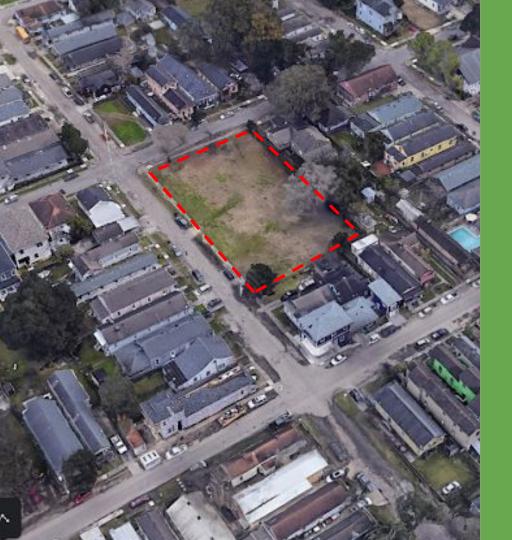
Louisiana Native Plant - Low Maintenance Landscape







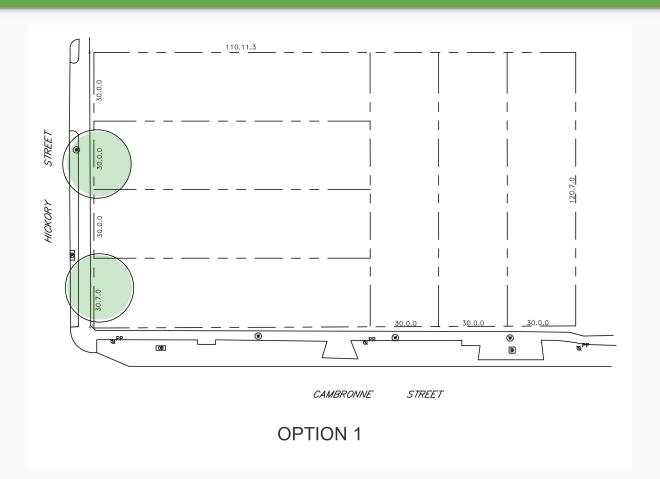




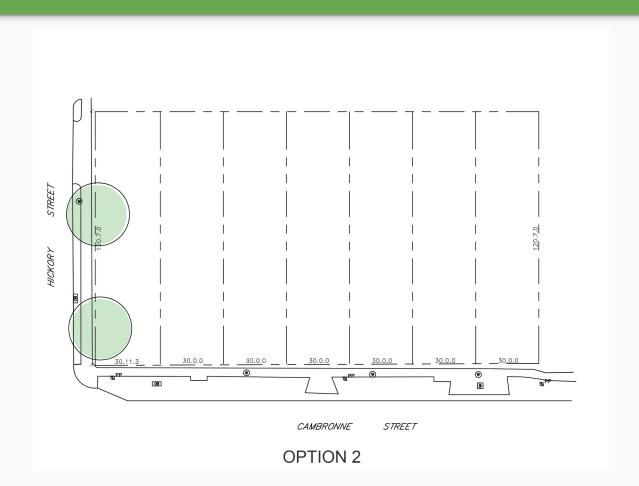
## Cambronne


Unit Mix	7 -2BR/ 7 -3BR
Number of Buildings	7
PBV/ Market	6 PBV/ 8 Market

#### SUBDIVISION OPTION 1



#### SUBDIVISION OPTION 2





## Tchoupitoulas & Pleasant

Unit Mix	TBD
Number of Buildings	TBD
PBV/ Market	36 PBV/ 11 Market

#### CONCEPT DIAGRAM



#### **CCCLT**



Crescent City Community Land Trust is committed to the longterm, sustainable renewal of New Orleans. Our mission is to increase opportunity and equity in New Orleans through community land trust-based commercial and residential development, helping local families access jobs, grow their own businesses, and live in affordable housing near areas of significant economic development and opportunity.

We create and support real estate development projects that provide longterm community benefits to the residents, families, and communities of New Orleans.

## Thanks!

Q+A

